Lincoln County 2016 King Tide Photos

On November 15 and 16, 2016, coastal communities in Lincoln County experienced a "King Tide". USEPA characterizes a King Tide as "... the highest predicted high tide of the year at a coastal location. It is above the highest water level reached at high tide on an average day ... (and) occurs when the orbits and alignment of the Earth, moon, and sun combine to produce the greatest tidal effects of the year." We were fortunate this year in that the King Tide occurred between 10:45 AM and noon on the 15th and 16th, permitting a terrific group of local officials and citizen volunteers to take photos documenting water levels along their communities' coastal shorelines. From the hundreds of photos taken, the following are those felt to be most representative of conditions during this year's King Tide.

Bremen

Heath Road Bridge



Heath Road Bridge



Town Landing



Hay Property



Hay Property



Bristol


Route 32 Chamberlain



Route 32 Chamberlain



New Harbor



Colonial Pemaquid



Colonial Pemaquid



Colonial Pemaquid























Boothbay

East Boothbay



East Boothbay



King Phillips Trail



Samoset Trail



Samoset Trail



Samoset Trail



Ocean Point



Ocean Point



Boothbay Harbor

Boothbay Harbor

McKown Point




Southport Bridge



McKown Point



McKown Point



Roads End Breakwater



Roads End Road




Bristol Lobster Pound



Bristol Lobster Sales



Carousel Marina Public Boat Ramp



Browns Wharf Inn



West Inner Harbor



East Inner Harbor



Browns Wharf Inn



Sea Pier



Barret Park Seawall



Captain Fish's Waterfront Inn




Footbridge



Footbridge Parking Lot



Footbridge Parking Lot



Whale Park



Kaler's Restaurant



Boothbay Harbor Shipyard



Damariscotta

Damariscotta Church Street Culvert



Damariscotta Church Street Culvert



Main Street Bridge



Main Street Bridge





















Miles Street



Mill Cove



Edgecomb

Eddy Road



Eddy Road



Newcastle

Damariscotta Mills



Fish Ladder



Oyster Creek



Route 215



South Bristol


The Gut



The Gut



The Gut



Christmas Cove



Christmas Cove



Christmas Cove



Southport

Cape Pond



Capitol Island




Capitol Island




Capitol Island



Hendricks Head




Hendricks Head



Town Landing




Mill Cove



Newagen



Pratts Island Bridge



Pratts Island Bridge



Route 27 Estuary near Cross Road




Westport Island

West Shore Road – Heal Pond Side



West Shore Road – Heal Pond Side



West Shore Road Opposite Heal Pond




West Shore Road Opposite Heal Pond



West Shore Road at Squam Creek



West Shore Road at Squam Creek



Wiscasset

Off Main Street Pier



Wastewater Treatment Plant



Wastewater Treatment Plant



Boat Launch



End Pleasant Street



Old Sheepscot Road

